Itinerary for 2017 Geologists of Jackson Hole Trip to Iceland


September 18-October 2, 2017 (new moon Sept, 19, Sunset 6:13PM)



Day 0,1, Sept 18, Arrive and stay in Reykjavik, Stay at Hotel Leifur Eirísksson

Places to visit

Reykjanes Peninsula-Mid ocean rift, Gunnuhver thermal area, Porbjarnarfel, Reykjavik city



Mid ocean rift comes ashore at the very SW corner of the Reykjanes peninsula


Day 2,3, Sept 19,20 Selfoss, Stay at Hótel Hlíð

Places to visit

Day 2. Pillow lava and hyaloclastite, grabens + geothermal power plant visit, Hveragerði - hike around the hot springs, bath in warm river etc - dinner at resturant Varmá?

Day 3. Þingvellir, Geysir Gullfoss.

Day4 enroute Hreppar Formation, Þjórsárdalur (Stöng viking farm, Gjáin, Hjálparfoss), Hekla etc





Lake Pingvallavatn, largest lake in Iceland, located in the 10-20km wide mid ocean ridge graben between the two normal faults bounding the rift

Day 4,5, Sept 21,22 Stay at Vik. Puffin Hotel

Places to visit


Day 4. En route, Seljalandsfoss, Hvammsmúli, Eyjafjallajökull eruption museum, Skógafoss, Dyrhólaey, Reynisfjara, Hjörleifshöfði, Fjaðrárgljúfur+Laki and Eldgjæa lava flow fields.

Day 5. Eldgja (if possible) otherwise

Holocene tephra sequences in Skaftártunga, Laki lava in the Skaftá River gorge, Brestir, Rootless cone groups Day 6 enroute-Laki cone row if possible, alternative Leiðólfsfell or Eldgjá lava and Ytri Dalbær section, Brestir, Laki and Eldgjá at Botnar - inverted landscape, Systrafoss and Systravatn etc.



Left, Seljalandsfoss Right, Skógafoss







Fjallsarlon, glacial lake at base of Fjallsjokull, part of Vatnajokull

Day 6,7, Sept 23,24 Stay at Hofn, Hotel Hofn

Places to Visit

Day 6 En route

Laki lava rise pits, Lómagnúpur, Skeiðarárhlaup, Skaftafell, Salthöfði, Kvíárjökull, Jökulsárlón, Reynivellir porphyry, Hestgerðismúli, Heinabergsjökull

Day 7. Roots of the volcanos Geitafell cone sheets, Slaufrudalur magma chamber roof and associated stoping, Ketillaugarfjalla and the ring dyke etc


Day 8 enroute-Moore roots Almannaskarð, Slaufrudalur, Lón, Eystrahorn.






Svartifoss, Skaftafell National Park, basalt pillars

Jokulsarlon, glacial lake at base of Vatnajokull



Skeidararsandur, largest glacial outwash plain and Oraefajokull & Hvannadalshnjukull,2119m, Iceland 's highest



Day 8, Sept 25 Stay at Blafell, Hótel Bláfell

Places to Visit

Day 8 en route to Breiðdalsvík.

Fauská sequence and landscape, Álftarfjörður volcano and dyke swarm, Teigarhorn mineral museum, Breiðdalur volcano and associated volcanics in Berufjörður and Breiðdalur

Stay in Breiðdalsvík

Day 9 enroute- Stöðvarfjörður, Sandfell in Fáskruðsfjörður, Reyðarfjörður volcanics and Neskaupsstaður. Or possibly

drive up to




Dykes cross cutting basalt layers, Berufjordur



Reydarfjordur, welded rhyolite tuff



Jokulsargljufur
9km canyon
formed by a
jokulhlaup(mas
sive glacial
melting caused
by a volcanic
eruption) 2500
years ago



Asbyrgi at northern end of Jokulsargljufur

Day 9,10,11, Sept 26,27,28 Stay at Myvatn, Hótel Laxá / Hótel Reynihlíð

Places to Visit

Day 9 En route to Myvatn

Egilsstaðir, Dimmifjallgarður/Möðrudalur, Hrossaborg, Jökulsárgljúfur, Dettifoss.

Day 10. Asbyrgi, Tjörnes, Húsavík, Þeistareykir etc.


Day 11. Mývatn area, Lake Myvatn, Viti crater, Krafla, Namafjall, Grjotagja, Hverfjall volcano, Mid ocean rift, Godafoss



Dettifoss, largest waterfall in terms of water volume discharge



Selfoss next to Dettifoss






Overlook of Lake Myvatn, a paradise of volcanology, from the North. Shown in the background is the conical Hverfjall crater and the Ludent crater. The lava in the foreground is <0.8Ma (Upper Pleistocene).



View of Lake Myvatn and rootless volcano cones from the Hverfjall Crater Rim



Day 12,13, Sept 29,30, Stay at Blönduós, Hótel Blanda

Places to Visit

Day 12 En route

Ljósavatnskarð, Akureyri, Tröllaskagi, Hofsós, Sauðakrókur.

Day 13 Skagi roundtrip, propagating rift+extreme environment.



Godafoss at sunset, waterfall of the gods, is 12m high and 30m wide named after a priest threw his statues of the Norse gods into the waterfall, hence Godafoss.

Day 14,Oct 1, Stay at Stykkishólmur Fosshótel

Places to Visit

Day 14 .en route to Snæfellsnes through Laxárdalur? Stykkishólmur, Kolgrafarmúli, Búlandshöfði etc Day 15 Snæfellsjökull, Jökulhálsaleið,

Arnastapi, Hellnar, Búðahraun, Eldborg á Mýrum, Borgarnes anticline, Hafnarfjall, end up in Reykjavik



Snaefellsnes, Stykkisholmur and basalt columns



Black sand beach near Olaesvik



Day 15, Oct 2 Stay at Reykjavik, Hótel Leifur Eirísksson

Depart on October 3





